



Panchromatic (Pan) and Multispectral (MS) Image Fusion or Image Merging Using UNB-Pansharp

Technology Development: Dr. Yun Zhang

Canada Research Chair (CRC) Laboratory in Advanced Geomatics Image Processing

Department of Geodesy and Geomatics Engineering University of New Brunswick (UNB), Canada





Characteristics of UNB-Pansharp:

(1) Fully automated, one step, fast process.(2) Optimal fusion results with:

- maximum detail increasing,
- minimum colour distortion, and
- natural colour and feature integration.





Examples of Fusion, Merging, or Pan-sharpening of 1. IKONOS, 2. Landsat ETM+, 3. QuickBird, 4. GeoEye-1, and 5. WorldView-2 Images






1. IKONOS Pan and MS Fusion, Merging or Pan-sharpening

Original IKONOS Pan and MS images courtesy of GeoEye Inc. (formerly Space Imaging Inc.) and the City of Fredericton

IKONOS Pan and MS Fusion

4m Multispectral





1m UNB-Pansharp

1m Panchromatic

IKONOS Pan and MS Fusion



4m multispectral image

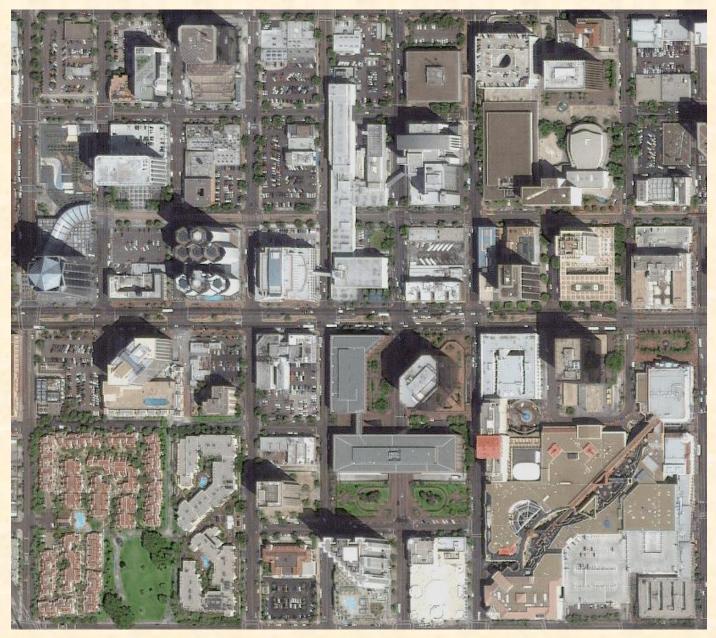
1m panchromatic image

1m UNB-Pansharp image

Pan and MS Fusion with Different Options



IKONOS Fusion (UNB-Pansharp), 1m, with colour enhancement




© CRC Laboratory in Advanced Geomatics Image Processing, UNB

IKONOS Fusion (UNB-Pansharp) 1m

Colour enhancement option

San Diego, USA







2. Landsat ETM+ Pan and MS Fusion, Merging or Pan-sharpening

Original Landsat ETM+ Pan and MS images courtesy of PCI Geomatics Inc.


Landsat 7 ETM+ Image Fusion (Band 123 in BGR)



15m Panchromatic

15m UNB-Pansharp result

Landsat 7 ETM+ Image Fusion (Band 234 in BGR)



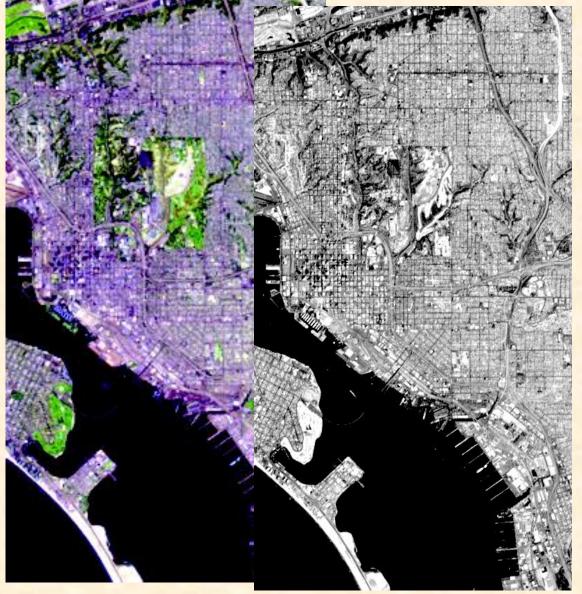


15m UNB-Pansharp Result

30m Multispectral

15m Panchromatic

Landsat 7 ETM+ Image Fusion (Band 357 in BGR)



30m Multispectral

15m Panchromatic

15m UNB-Parsharp Result





3. QuickBird Pan and MS Fusion, Merging or Pan-sharpening

Original QuickBird Pan and MS images courtesy of DigitalGloble Inc. and the City of Fredericton

QuickBird 2.8m MS

QuickBird 0.7m Pan

QuickBird 0.7m MS, UNB-Pansharp

QuickBird 0.7m MS, UNB-Pansharp & Color Enhancement

QuickBird, 2.8m MS, 123 in BGR

QuickBird, 0.7m Pan

QuickBird, 0.7m MS, 123 in BGR, UNB-Pansharp

QuickBird, 2.8m MS, 234 in BGR

QuickBird, 0.7m Pan

QuickBird, 0.7m MS, 234 in BGR, UNB-Pansharp

© CRC Laboratory in Advanced Geomatics Image Processing, UNB

40

QuickBird, 2.8m MS, 123 in BGR



20

© CRC Laboratory in Advanted Geomatics Image Processing, UNB

QuickBird, 0.7m MS, 123 in BGR, UNB-Pansharp

QuickBird, 0.7m MS, 123 in BGR, UNB-Pansharp with Enhancement

© CRC Laboratory in Advanted Geometics Image Processing, UNB

20

QuickBird, 2.8m MS, 234 in BGR

QuickBird, 0.7m Pan

60

© CRC Laboratory in Advanced Geomatics Image Processing, UNB

QuickBird, 0.7m MS, 234 in BGR, UNB-Pansharp

- 12

QuickBird, 0.7m MS, 234 in BGR, UNB-Pansharp with Enhancement

© CRC Laboratory in Advanted Geomatics Image Processing, UNB

0

QuickBird, 2.8m MS, 123 in BGR

QuickBird, 0.7m Pan

QuickBird, 0.7m MS, 123 in BGR, UNB-Pansharp

QuickBird, 0.7m MS, 123 in BGR, UNB-Pansharp with Enhancement

QuickBird, 2.8m MS, 234 in BGR

QuickBird, 0.7m Pan

QuickBird, 0.7m MS, 234 in BGR, UNB-Pansharp

QuickBird, 0.7m MS, 234 in BGR, UNB-Pansharp with Enhancement





4. GeoEye-1 Pan and MS Fusion, Merging or Pan-sharpening

Original GeoEye-1 Pan and MS images courtesy of GeoEye Inc.

GeoEye-1, 2m MS, 123 in BGR

GeoEye-1, 0.5m Pan

GeoEye-1, 0.5m MS, 123 in BGR, UNB-Pansharp

GeoEye-1, 2m MS, 234 in BGR

GeoEye-1, 0.5m Pan

GeoEye-1, 0.5m MS, 234 in BGR, UNB-Pansharp

GeoEye-1, 2m MS, 123 in BGR



@ CRC Laboratory in Advanced Geometrics Indogs Processing, JNS

GeoEye-1, 0.5m MS, 123 in BGR, UNB Pansharp

CRC Laboratory in Advanced Geometrics In logs

GeoEye-1, 2m MS, 123 in BGR

C Laboratory in Advanced Geometry Incode Processing, UNB



Í

Server and the server ser

S.

0

83

HHHHA

- With

Contraction of the second CRC Laboratory in Advanced Processing, UNB

No. of the second secon

GeoEye-1, 0.5m MS, 123 in BGR, UNB-Pansharp

La vorotory in Advanced Scomptors Inche Processing, UNB

GeoEye-1, 2m MS, 123 in BGR

GeoEye-1, 0.5m Pan

GeoEye-1, 0.5m MS, 123 in BGR, UNB-Pansharp

GeoEye-1, 2m MS, 123 in BGR (8 times enlarged)

GeoEye-1, 0.5m Pan (2 times enlarged)

GeoEye-1, 0.5m MS, 123 in BGR, UNB-Pansharp (2 times enlarged)





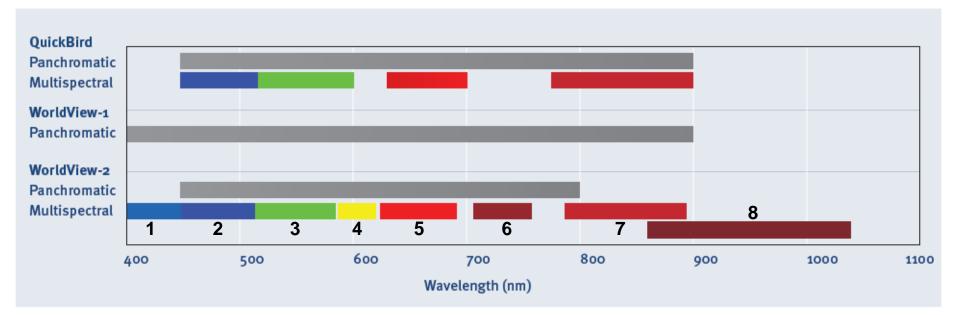
5. WorldView-2 Pan and MS Fusion, Merging or Pan-sharpening

Original WorldView-2 Pan and MS images courtesy of DigitalGloble Inc.



THE 8 SPECTRAL BANDS OF WORLDVIEW-2

WorldView-2 is the first commercial high-resolution satellite to provide 8 spectral sensors in the visible to near-infrared range. Each sensor is narrowly focused on a particular range of the electromagnetic spectrum that is sensitive to a particular feature on the ground, or a property of the atmosphere. Together they are designed to improve the segmentation and classification of land and aquatic features beyond any other space-based remote sensing platform.



www.DigitalGlobe.com

WV2 MS 2.0m, 2, 3, 5 (b, g, r)

WV2 Pan 0.5m

UNB PanSharp (standard) WV2 MS 0.5m, 2, 3, 5 (b, g, r)

UNB PanSharp (enhanced) WV2 MS 0.5m, 2, 3, 5 (b, g, r)

WV2 MS 2.0m, 1, 4, 6 (b, g, r)

i

WV2 Pan 0.5m

UNB PanSharp (standard)) WV2 MS 0.5m, 1, 4, 6 (b, g, r)

UNB PanSharp (enhanced)) WV2 MS 0.5m, 1, 4, 6 (b, g, r)

WV2 MS 2.0m, 1, 3, 6 (b, g, r)

E

WV2 Pan 0.5m

UNB PanSharp (standard) WV2 MS 0.5m, 1, 3, 6 (b, g, r)

UNB PanSharp (enhanced) WV2 MS 0.5m, 1, 3, 6 (b, g, r)

WV2 MS 2.0m, 5, 7, 8 (b, g, r)

WV2 Pan 0.5m

UNB PanSharp (standard) WV2 MS 0.5m, 5, 7, 8 (b, g, r)

UNB PanSharp (enhanced) WV2 MS 0.5m, 5, 7, 8 (b, g, r)





Conclusion

UNB-Pansharp:

- Fully automated, one step, fast process.

- Optimal fusion results with:

- maximum detail increasing,
- minimum colour distortion, and
- natural colour and feature integration.

Further information on UNB-Pansharp can be found at:

http://studio.gge.unb.ca/UNB/zoomview/PERS_Vol70_No6_paper.pdf http://studio.gge.unb.ca/UNB/zoomview/PERS_Vol70_No6_cover.jpg http://studio.gge.unb.ca/UNB/zoomview/publications.html

Acknowledgements

The original Pan and MS images are provided by:

- DigitalGlobe, http://www.digitalglobe.com/
- GeoEye, http://combination.digitalglobe.com/
- PCI Geomatics, http://www.pcigeomatics.com/
- The City of Fredericton, http://www.fredericton.ca/en/
- **CFB Gagetown**, <u>http://www.army.forces.gc.ca/cfb_gagetown/</u>