

Generation and Assessment of VMF1-Type Grids Using North-American Numerical Weather Models

<u>Landon Urquhart^{1,4}</u>, Marcelo Santos¹, Felipe Nievinski², and Johannes Böhm³

¹ Dept. of Geodesy and Geomatics Engineering, University of New Brunswick, Canada

² Dept. of Aerospace Engineering Sciences, University of Colorado at Boulder, USA

³ Institute of Geodesy and Geophysics, Vienna University of Technology, Austria

⁴ Currently at Nexteq Navication

Overview

- Use of Numerical Weather Models (NWM) for geodetic purposes
- IERS Conventions
 - Vienna Mapping Functions 1
- Comparison of VMF1 and zenith delays
 - ECMWF, NCEP, CMC-GEM
- Tests using VLBI CONT08
- Conclusions and Future Work

— Numerical Weather Models for Geodesy

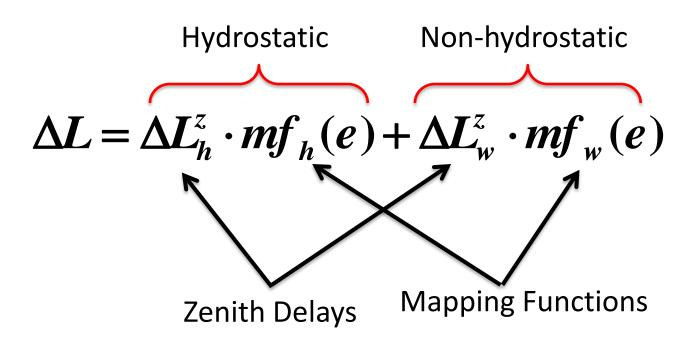
 NWM are being used for modeling troposphere delay, atmospheric pressure loading, gravity effects,

 Generally, a lack of consistency. Progress being made: http://ggosatm.hg.tuwien.ac.at/

Redundancy concerns

Troposphere Delay Modelling

According to IERS Conventions (2010):



Vienna Mapping Functions 1

Derived from ECMWF (6 hour basis):

$$mf(\epsilon) = \frac{1 + \frac{a}{1 + \frac{b}{1 + c}}}{\sin \epsilon + \frac{b}{\sin \epsilon + c}}$$

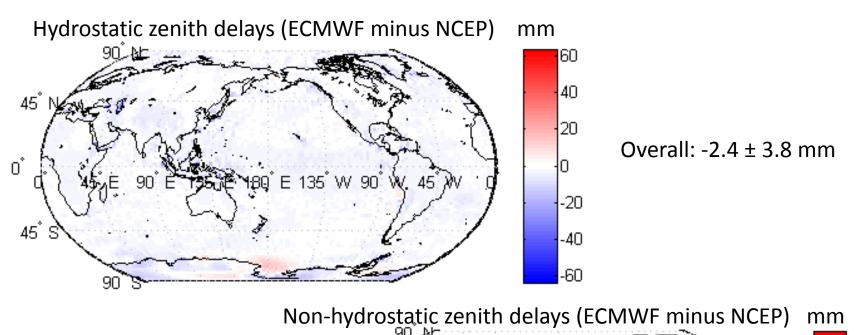
a -- Ray-tracing at fixed elevation angle of 3.3 degrees
b, c -- from empirical functions, latitude and day-of-year dependent

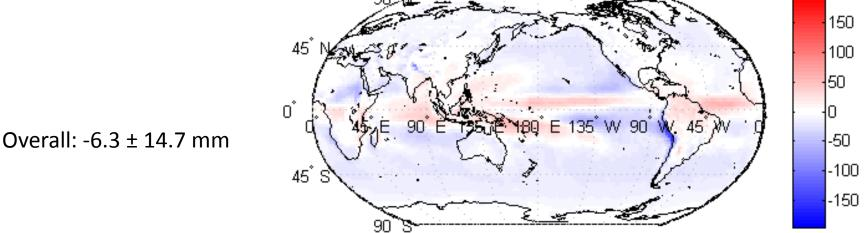
UNB Realizations of VMF1

- UNB implementation:
 - NOAA-NCEP Reanalysis (also CMC-GEM)
 - Available on 6 hour basis
 - Only use gridded format (2.0 x 2.5 lat. long. grid)
 - See http://ggosatm.hg.tuwien.ac.at/DELAY/readme.txt

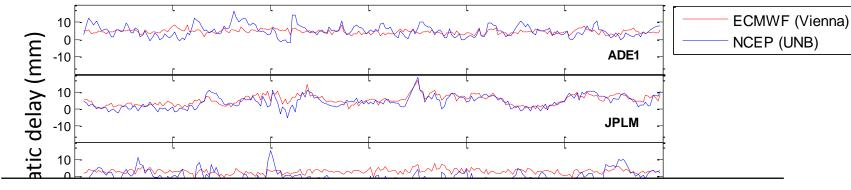
- Independent ray-tracing algorithms
 - Nievinski (2009)

Zenith Delay Comparison (2010)





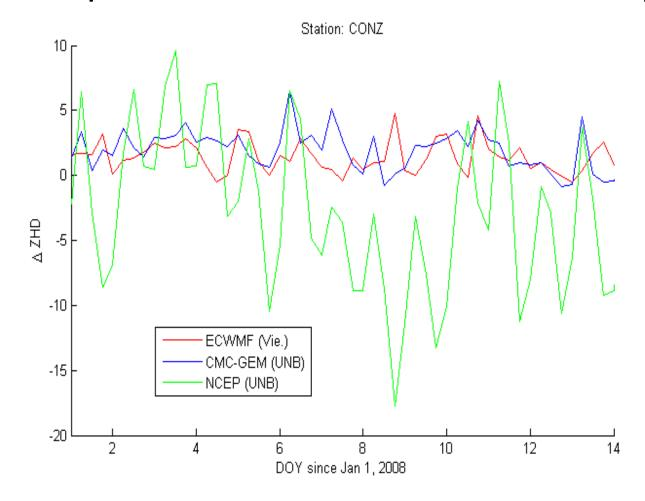
Comparison w.r.t. Saastamoinen Delays



Average statistics over all stations

Zenith Hydrostatic Delays	Bias	Std. Dev.
ECMWF (Vienna)	3.27 mm	2.18 mm
NCEP (UNB)	1.95 mm	4.22 mm

Comparison w.r.t Saastamoinen Delays



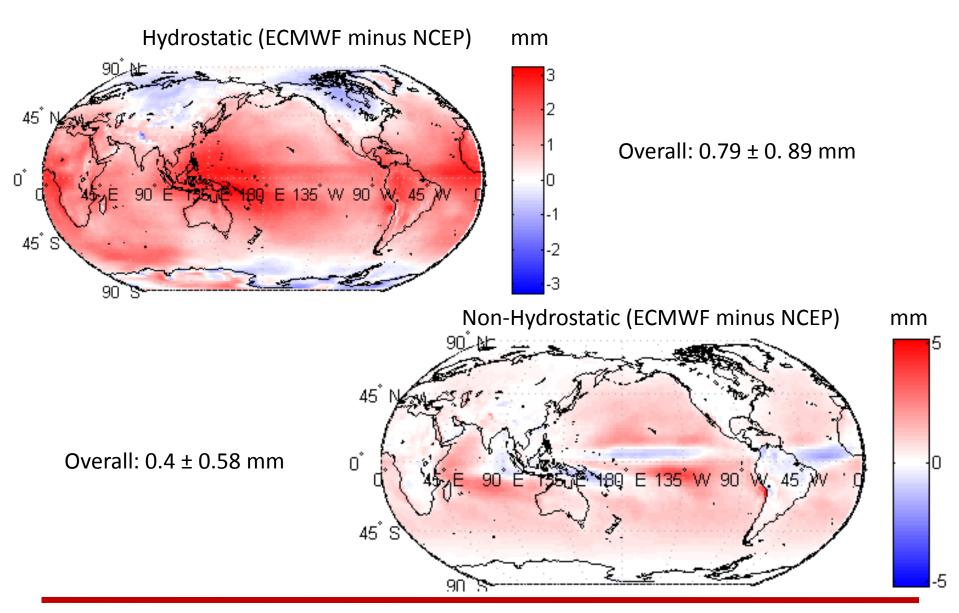
NCEP ZHD much noisier. Believed to be implementation issue in treatment of NCEP data in our algorithms

—— Comparison of Mapping Function Errors —

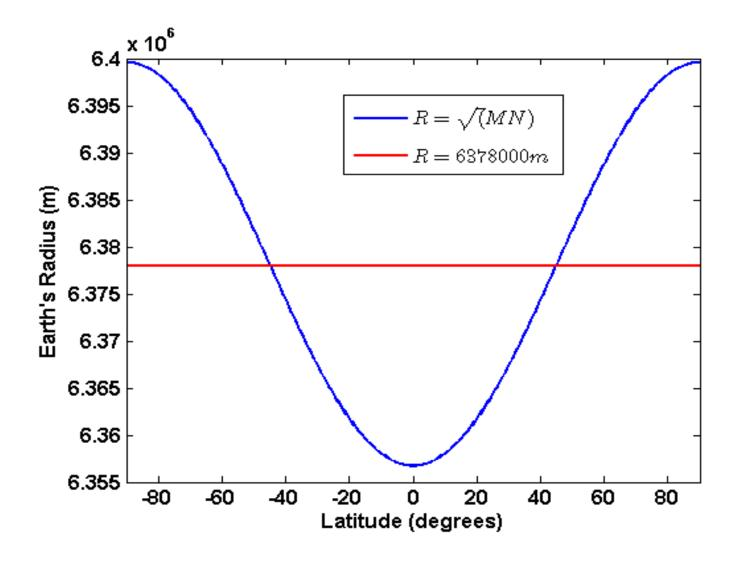
Use rule of thumb (MacMillan and Ma, 1994;
Boehm et al., 2008):

Bias in station height is approximately equal to 1/5 bias in slant delay at 5 degrees elevation angle

Difference in Station Height due to Mapping Functions

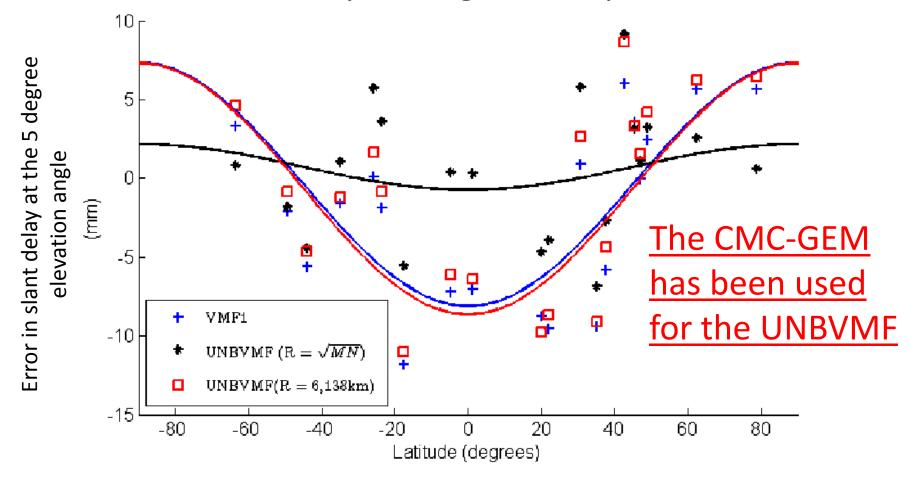


Effect of Earth's Radius on Slant Hyd. Delay



Comparison to 3D ray-tracing

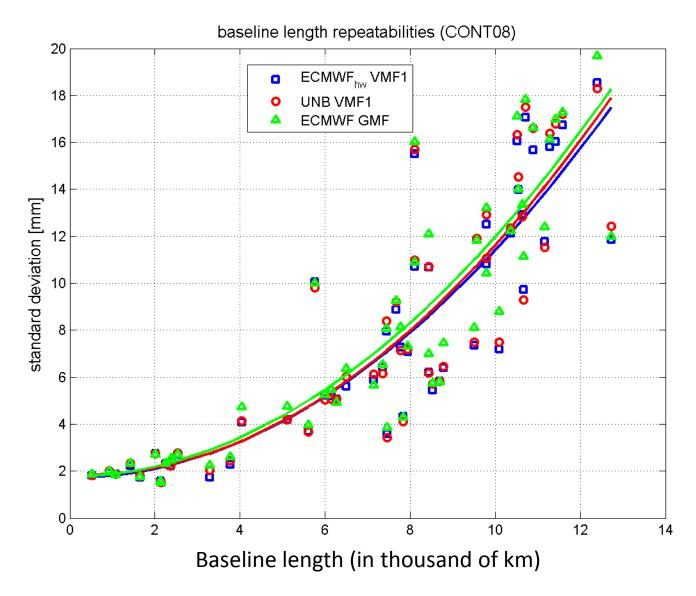
Three dimensional ray-tracing uses ellipsoidal coordinates



Systematic effect of ± 2mm error in station height

VLBI Results – CONT08

CONT08 ... see JOGE Vol. 85, No. 7, 2011



Conclusion

- 1. NWM will continue to improve. As they do, they will become more useful for geodetic purposes.
- 2. We have been generating VMF1-type grids using NCEP and CMC-GEM models at UNB.
- 3. Addresses consistency and redundancy issues.
- 4. Test results:
 - Zenith delays (ECMWF NCEP):
 - Hydrostatic: -2.4 ± 3.8 mm
 - Non-hydrostatic: -6.3 ± 14.7 mm
 - 2. Comparison to Saatamoinen:
 - NCEP: 2 mm (bias); 4 mm (st. Dev.)
 - NCEP "noisier" than GEM

Conclusion

- 5. Test results (cont.):
 - Difference in Station Height (ECMWF NCEP):
 - Hydrostatic: 0.8 ± 0.9 mm
 - Non-hydrostatic: -0.4 ± 0.6 mm
 - 1. Different radius of curvature:
 - 1. ± 2 mm difference
 - 2. Impact on baseline repeatability (VLBI CONT08):
 - VMF1 and UNB-VMF1 closer together than GMF
 - GMF → higher values

Future Work

Tests ... More tests!

- Comparisons in the position domain
 - GPS campaigns, effect on mean station position

- Provision of UNB-VMF1 to public
 - Similar to current service
 - Act as a backup or alternative for users.

Acknowledgements

 Matthias Madzak (TU Vienna) for processing the VLBI results

 The weather agencies (ECMWF, NCEP and CMC) for providing access to the NWM data

 Natural Sciences and Engineering Research Council of Canada (NSERC) for funding the research.